The history of Ordnance Survey 'County' boundaries





Ordnance Survey (OS) practice as regards marking 'County' boundaries has always had a significant effect on public understanding and perception of what the counties are. This overview describes the history of OS 'County' boundary marking from the founding of OS in 1791 until the local government changes of the 1970s. Whilst there are many excellent publications covering the history of OS policy and practice, these cover 'County' boundaries amongst many other issues. This overview is intended to provide a clearer perspective by focussing specifically on the OS's approach to 'County' boundaries.

The Old Series 1805-1873

The Ordnance Survey was founded in 1791 with the primary aim of preparing a map of Great Britain on a scale of 1" to 1 mile. The resulting maps (the *Old Series*), published between 1805 and 1873, are the first reasonably accurate maps covering the whole of England and Wales. According to Oliver the county boundaries on the earlier (say pre-1830) sheets are sometimes a bit 'dodgy' but on some of the later sheets considerable care was taken."

The First Edition county series maps 1840 – 1893

From 1824 Ireland had been surveyed on a scale of 6" to 1 mile (1:10560). In 1840 a similar survey was commenced in Great Britain. The survey of England and Wales was completed in 1888 and of Scotland in 1896. From 1853 the scale was amended to 25" to 1 mile (1:2500). The maps were produced on a county-by-county basis. The maps created by this survey are collectively known as the *First Edition*^[6,10].

A major aspect of this survey was the "mereing" of the numerous and diverse public boundaries which until that point were only known "by repute", few having been explicitly set down in any statute. OS took great care over the mereing of reputed boundaries, perambulating the boundaries with locally appointed meresmen. The results were recorded in Boundary Remark Books, Boundary Sketch Maps and Journals of Inspection all of which are held at the National Archives.

As the survey progressed so the mered boundaries were recorded onto the published 1:2500 and 1:10560 maps. This process involved the creation of the Boundary Record Sheets which formed the OS's key record of public boundaries. Figure 1 is a key to the boundaries depicted on the maps^[3,7].

Description.	Boundary.	Writing	Description.	Boundary.	Writing
County and County } Corporate }		3	Boroughs (Municipal)	(34) described	В
Ridings and Quarter \ Sessional Divisions		R	Municipal Wards -	Nil 54 described	W
Liberties Parliamentary County		LP	Cities returning Members - Cities, Episcopal and Prescriptive, not re-		C
Divisions 5 Superintendent Regis- 1 trar's Districts - 5	<u>A</u>	R		3 1	B
Registrar's Districts -	B · ·	R	Other Towns Parishes, Ancient or Mother	No.	B
Hundreds or other similar Divisions, a.g. Rapes, Wards, Wapen-		E	Civil Parishes or Townships - }		T
Boroughs (Parliamontary)	(B ⁴⁷ dosembed)	В	Divisions of Townships		T
Divisions of Paris.	(B* desembed)	D	Subdivisions of Town- ships }		$ \mathcal{I} $

Figure 1. The boundary markings on 1:2500 maps from circa 1860 to about 1889 - from Booth 1980^[3].

Figure 2 shows an example of 'County' boundary from the First Edition, showing Newtown in Cheshire which lay close to the Derbyshire border.

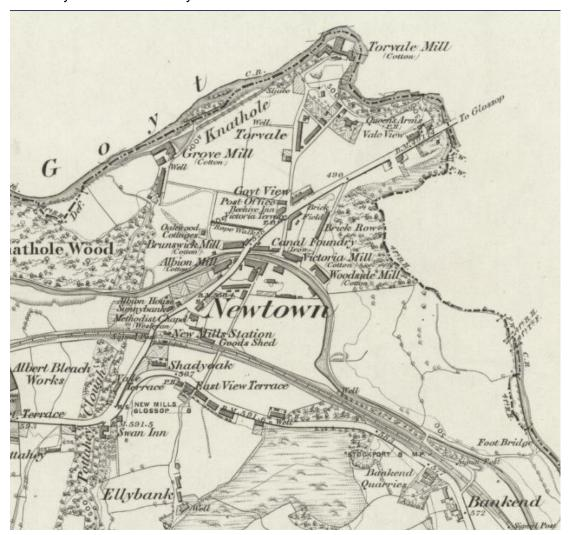


Figure 2. First Edition map of Newtown in Cheshire, showing the 'County' boundary with Derbyshire.

The First Edition maps used the same boundary marking for 'County and County Corporate'. Following a Treasury instruction in 1879, the counties corporate were no longer given 'County' boundaries.

The Counties (Detached Parts) Act 1844 deemed many detached parts of counties in England and Wales to lie within the county in which they were locally situate "for all Purposes". OS reflected these changes as changes to 'County' boundaries on its First Edition maps.

The Divided Parishes and Poor Law Amendment Act 1876 enabled the recently created Local Government Board to make an order to eliminate detached parts of parishes. The Board was empowered to provide for a change in the county of such areas if this was requisite. The Redistribution of Seats Act 1885 stated that these changes were to apply to parliamentary areas also. Only a few small areas were affected. OS reflected these changes as changes to 'County' boundaries.

The Second Edition county series maps 1891 - 1915

In England and Wales survey work began in 1891 on what became known as the *Second Edition* of the 1:2500 and 1:10560 maps. This was completed in 1914. In Scotland the Second Edition survey began in 1892 and was completed in 1905^[6,10].

The completion of the First Edition and the commencement of work on the Second Edition happened at around the same time as the passing of the Local Government Act 1888 and the Local Government (Scotland) Act 1889, two major pieces of legislation which had a profound impact on OS practice in relation to 'County' boundary marking. The First Edition maps, therefore, generally reflect OS practice before this legislation and the Second Edition maps reflect OS practice after this legislation.

The Local Government Act 1888 Act created a new set of administrative areas in England and Wales which it labelled 'administrative counties' and 'county boroughs'. Section 59(2) of the Act rearranged the geographical framework of many forms of administration that had traditionally been based on the counties, saying that:

"A place which is part of an administrative county for the purposes of this Act shall, subject as in this Act mentioned, form part of the county of all purposes, whether sheriff, lieutenant, custos rotulorum, justices, militia, coroner, or other."

The Local Government (Scotland) Act 1889 set up a similar system of local government, with its 'counties' and 'counties of city' being analogous to the 'administrative counties' and 'county boroughs' of the 1888 Act. Section 49(1) of the Local Government (Scotland) Act 1889 made similar provisions for Scotland to those made by Section 59(2) of the 1888 Act for England and Wales.

Following these acts the OS had to deal with the creation of administrative counties and county boroughs and with the provisions of Section 59(2) of the 1888 Act and Section 49(1) of the 1889 Act which affected the definition of 'county' for many other purposes, though not for parliamentary areas.

Figure 3 shows the boundary marking used on the Second Edition and the subsequent Third Edition maps from around $1889 - 1944^{[3,7]}$.

Name of Area.	Boundary.	Writing.
County	encounted Commissions amounted	C
County Administrative Division }		S On margina only
County Boroughs }	Boundary described	6
County Burgh	Boundary described	E
Parliamentary County } Division	Boundary described	P
Borough (Parliamentary)	Boundary described	В
Division of Parliamen- tary Borough}	Boundary described	D
Borough (Municipal)	Boundary described	D
Municipal Ward	Boundary described	W
Urban District and } Burgh (Scotland) }	Boundary described	U
Rural District	· Boundary described	R
Civil Parish		P

Figure 3. The boundary markings on 1:2500 maps from circa 1889 to 1944 - from Booth 1980^[3].

The OS took the approach of maintaining a single 'County' boundary on its maps. However, this boundary now showed the counties as defined by Section 59(2) of the 1888 Act or Section 45(1) of the 1889 Act. The new 'administrative county' boundaries were depicted as 'County Administrative Division' boundaries within the new 'County' boundaries. However, 'County Boroughs' and 'County Burghs' were shown separately.

This approach led to there being significant differences in the 'County' boundaries on the Second Edition maps compared to the First Edition. These differences initially resulted from the provision of the 1888 Act that an urban sanitary district was not to be split across more than one administrative county. Many urban sanitary districts had crossed county boundaries. Based on population, these were now

ascribed to lie in a single administrative county. The whole of each urban sanitary district also now lay in a single county for the purposes listed in Section 59(2) of the 1888 Act.

Figure 4 shows a Second Edition map of the same area for which a First Edition map was presented in Figure 2. Newtown lay in the New Mills urban sanitary district. The 1888 Act deemed the whole of this urban sanitary district to be part of the new administrative county of Derbyshire and, hence, to be part of Derbyshire for all the purposes listed in Section 59(2) of the 1888 Act. Hence, whilst the 'County' boundary on the First Edition map (Figure 2) placed Newtown in Cheshire, on the Second Edition map (Figure 4), the 'County' boundary showed Newtown as lying in Derbyshire.

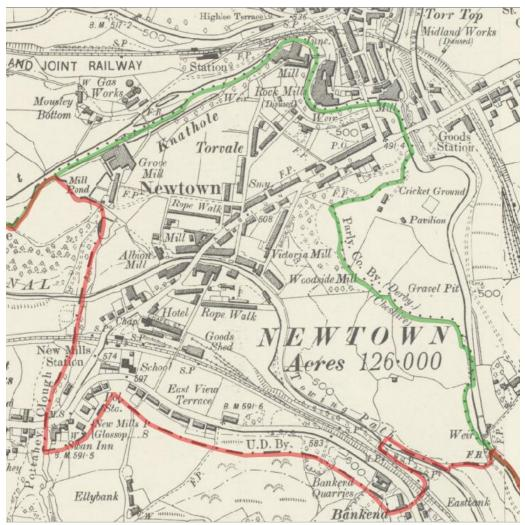


Figure 4. Second Edition map showing the Newtown area of the New Mills urban sanitary district. The red line traces the 'County' boundary on the map. The green line traces the 'Parly. Co. By.' on the map.

OS did, however, continue to show the counties as unaffected by the 1888 and 1889 acts on the Second Edition maps. It did so under the label 'Parliamentary County', ostensibly since parliamentary areas were not affected by the local government legislation. This boundary is marked on the Second Edition map in Figure 4 by the label "Parly. Co. By." above the parish boundary. The relevant counties are also named both above and below the Parliamentary County boundary.

The approach taken by both the OS and the General Register Office (GRO) was to view the 1888 and 1889 local government acts as having created a whole new set of administrative areas. Both the OS and the GRO began to use the phrase *Ancient or Geographical Counties* to refer to the counties as unaffected by these acts. Both bodies saw a need to make this distinction. The 1911 edition of the OS's *Notes on County, Parish, Borough and other Boundaries*^[13] pointed out that:

"The counties now shown on OS maps, both of England & Wales and of Scotland, are of two kinds, viz, Parliamentary - agreeing generally with the Ancient or Geographical County as existing at the passing of the Redistribution of Seats Act 1885, and Administrative - as defined by the Local Government Act 1888, and the Local Government (Scotland) Act 1889."

The GRO continued to produce statistics for the Ancient or Geographical Counties in the 1891, 1901 and 1911 census reports. Figure 5 shows an extract from the return for Monmouthshire from 1891^[4].




Figure 5. Extract from the County tables for Monmouthshire from the 1891 Census, showing the continued enumeration and existence of the Ancient or Geographical County of Monmouth^[4].

The differences between the OS's 'County' boundaries as on the Second Edition and those of the Ancient or Geographical Counties gradually increased over the next few decades as small piecemeal changes were made to administrative county areas which were reflected in changes to the counties for the purposes of Section 59(2) of the 1888 Act. Similar changes to the new local government areas took place in Scotland. All such changes were reflected as changes in 'County' boundaries on OS maps but not as changes to the 'Parliamentary County' boundaries.

The Representation of the People Act 1918 marked the end of use of the Ancient or Geographical Counties for any major form of public administration. By this act, parliamentary areas were recast in terms of the then local government areas. The OS ceased to show the Ancient or Geographical Counties after this point. The new parliamentary areas were depicted with a 'Co. Const.' label. The GRO also ceased to produce statistics for the Ancient or Geographical Counties from its 1921 Census, although it continued to refer to them in later reports^[5].

National Grid Mapping 1944-1974

To coincide with the introduction of large-scale maps on the National Grid, a new set of boundary markings was introduced. These are shown in Figure 6^[3,7].

Henceforth in Scotland, OS showed only the local government areas, marking 'County (County Council)', 'County of City' and 'Burgh' etc. areas.

In England and Wales OS began to explicitly denote 'Administrative County'. It also began to apply the label 'Geographical County' on its maps to the areas it has been labelling as simply 'County' since 1889. According to the 1951 edition of Administrative Boundaries in Great Britain^[14]:

"the term 'geographical county' appears to have no legal definition but to a popular and convenient term referring to county at large, i.e. inclusive of county borough and bounded for lieutenancy and assizes purpose."

Whilst the term 'geographical county' had no legal definition, the areas it covered were those defined legally by Section 59(2) of the 1888 Act and which OS had been marking as simply 'County' since 1888. The introduction of the term 'Geographical County' to describe these areas has caused confusion

since these are not the same entities or areas as the Ancient or Geographical Counties, a term OS had always used to refer to the pre-1888 counties.

			CHARACTER		
EN	GLAND & WALES	Areas	Boundary	Marginal	Body Name
1	raphical Countyinistrative County with I		(Not described)		Not an 1:1250
	1with C	Geo County	Ad Co Bdy Ad Co Bdy	ADMIN CO	
Coun	ty Borough & Parish		CB Bdy	CO BORO	*
. 9	Municipal Borough		MB Bdy	MB	B
County	Urban District		U D Bdy	UD	
DÖ	Rural District		R D Bdy	R D	
Civil	Parish		(Not described)	PH	P

		CHARACTER	
SCOTLAND Areas	Boundary	Marginal	Body Name
County (County Council) (alone) — do — (coincident with ph)	Co Cnl Bdy line 12 3 6 Co Cnl Bdy	} ø	Not on 1:1250
County of City(not with ph) — do —(with ph)	a	Not abbrev	B
Burgh (not with ph) — do — (with ph)	Burgh Bdy Hne 10 2 3 Burgh Bdy line 13 3	BURGH	
District Council Area (not with ph) — do — (with ph)	Dist Bdy line 8 2 3 Dist Bdy	} DISTRICT	
Civil Parish	(Not described)	PH	P

Figure 6. OS boundary symbols in use from 1944 to 1950 - from Booth 1980^[3].

In 1980 Booth^[3] made the following observation:

"Geographical County - this term has never been defined by statute. OS defines it as the area within the Lord Lieutenant's jurisdiction, i.e. the county referred to in his Commission. Before 1974 the geographical county was taken to include both the administrative counties and any county boroughs which were defined within the area specified. This was post-1888, regarded as the pre-1888 county. Acts or Orders which changed county boundaries "for all purposes" automatically altered the limits of the geographical county which otherwise remaining unaltered."

This gives an interesting perspective on OS practice as regards 'County' boundaries since 1889. It implies that OS's continuation of marking boundaries for 'County' and later 'Geographical County' was driven to some extent by a wish to maintain something akin to the Ancient or Geographical Counties on its maps. The areas depicted were contemporary administrative areas which were also reasonably close approximations to the Ancient or Geographical Counties. They were "post-1888, regarded as the pre-1888 county".

Following the local government reforms of the early 1970s, the OS began to mark the 'counties' of the Local Government Act 1972 in England and Wales under the unqualified label 'county' on its maps and to mark the new 'regions' and 'districts' of the Local Government (Scotland) Act 1973 in Scotland. At that point, the OS ceased to show anything like the Ancient or Geographical Counties on its maps.

Concluding Remarks

From its earliest days, OS practice in relation to 'County' boundaries has been influenced not just by a need to show them as important administrative areas but by the fact that the counties also form the standard geography of Great Britain. The First, Second and Third Edition surveys were even conducted on a county-by-county basis. On top of this, the counties are also important historical and cultural entities – sources of loyalty and identity and the basis of innumerable sporting, social and cultural activities. Until the 1970s, OS followed an approach which kept something akin to the counties of our history on its maps.

The 'County' boundaries initially depicted by OS were those previously known 'by repute' and mered by OS in its first national survey. OS reacted pragmatically to the effects of Counties (Detached Parts) Act 1844, the Divided Parishes and Poor Law Amendment Act 1876 and the Redistribution of Seats Act 1885, showing these as changes to the 'County' boundaries.

OS and GRO viewed the Local Government Act 1888 and the Local Government (Scotland) Act 1889 as different in nature to that previous 19th-century legislation which had led to minor changes in 'County' boundaries. The phrase 'Ancient or Geographical County' was used to make clear the distinction between the ancient areas and those new administrative areas created by these acts.

Following the implementation of the 1888 and 1889 Acts, OS's 'County' boundaries became those counties 'for all purposes' of these acts. These were always different from the Ancient or Geographical Counties in many small areas. These differences grew as local government boundaries were amended.

OS retained the Ancient or Geographical Counties on its maps in the guise of 'Parliamentary Counties'. This approach may not have been simply due to the administrative importance of these areas. OS had spent decades mereing these ancient boundaries and their historical value must have been obvious at that time. They would also still have been the areas meant by the term 'county' in everyday speech and on which innumerable sporting, social and cultural activities were based.

When parliamentary constituencies were redrawn in 1918, OS ceased to mark the Ancient or Geographical Counties. By then, however, OS seemed to view the 'Counties' it had been marking on its maps since 1889 as some kind of approximation to these ancient counties.

Booth's^[3] comment that the post-1944 'Geographical County' was "post-1888, regarded as the pre-1888 county" certainly suggests that OS was trying to keep something akin to the Ancient or Geographical Counties on its maps. The adjective 'Geographical' makes it clear that the importance of these areas was as a geographical framework (i.e. rather than deriving from their use as lieutenancy areas).

The removal of anything like the historic counties from OS maps following the local government changes of the 1970s may have made sense in terms of the legislation, but it did rather overlook the purpose of the retention of the 'Geographical County' boundaries on OS maps until that point.

Despite not being used as basis for public administration since 1918, the counties of our history remain of interest and relevance. In recent years, many publishers and data providers have begun to refer to the 'historic counties' and supply data on them, including The Office for National Statistics^[12], Encyclopædia Britannica^[2], Wikidata^[16], the Historic Counties Trust^[9] and the Gazetteer of British Place Names^[1]. These all follow the precedent set by the OS and GRO after the 1888 and 1889 local government acts, by considering the 'historic counties' to be those as existing before the passing of these acts. The term 'historic county' is essentially a proxy for the archaic 'Ancient or Geographical County'.

The 'historic counties' as defined within the Historic Counties Standard^[8] are essentially the same as what the GRO and OS referred to as the Ancient or Geographical Counties, albeit that the Standard takes a slightly different approach to dealing with the Counties (Detached Parts) Act 1844 and the Divided Parishes and Poor Law Amendment Act 1876. The Office for National Statistics has adopted the Standard for its definition of Historic County within its *Index of Place Names in Great Britain*^[12]. The explanatory text makes it clear that ONS takes the view that the 1888 and 1889 local government acts did not affect the historic counties (see Figure 7).

Historic County Name

Field Name: CTYHISTNM

Name of the historic county in which the place is situated.

The historic counties of Great Britain (also known as ancient counties, counties proper, geographical counties or traditional counties) have existed largely unchanged since the Middle Ages. Their original administrative function became the responsibility of separate administrative counties and county councils set up by the Local Government Act 1888 and the Local Government (Scotland) Act 1889. It was these administrative counties and county councils that were abolished in England and Wales in 1974 by the Local Government Act 1972, and in Scotland in 1975 by the Local Government (Scotland) Act 1973, not the historic counties.

While no longer a statistical geography, the historic counties are now included in the IPN for those users who wish to use them for historic, traditional or cultural purposes. They are recommended as a stable, unchanging geography which covers the whole of Great Britain.

The boundaries of the historic counties used here are those defined in Definition A of the Historic Counties Standard published by the Historic Counties Trust, whereby detached parts of counties are not separately identified, but are associated with their host county.

Figure 7. Extract from the Office for National Statistics' Index of Place Names in Great Britain^[12].

Since 2017, OS has included 'historic county' boundaries in its Boundary-Line product. This move acknowledges the wisdom of OS practice from 1791 to 1974 in keeping the historic counties, or something close to them, on its maps. The counties are an important part of the history and geography of Great Britain and deserve their place in the data provided by the national mapping agency.

References

- [1] Association of British Counties, 2021, *Gazetteer of British Place Names*, http://www.gazetteer.co.uk
- [2] Encyclopædia Britannica Inc, 2021, *Encyclopædia Britannica Online*, https://www.britannica.com/
- [3] Booth, J.R.S., 1980, Public Boundaries and Ordnance Survey 1840 1980, Ordnance Survey of Great Britain
- [4] Census of England and Wales 1891, General Register Office, HMSO
- [5] Census of England and Wales 1961, General Register Office, HMSO
- [6] Harley, J.B., 1964, *The Historian's Guide to Ordnance Survey Maps*, National Council of Social Science
- [7] Harley, J.B., 1975, Ordnance Survey Maps a descriptive manual, Ordnance Survey of Great Britain
- [8] Historic Counties Trust, 2021, *Historic Counties Standard*, https://www.historiccountiestrust.co.uk/Historic Counties Standard.pdf
- [9] Historic Counties Trust, 2021, *Historic County Borders Project*, https://www.county-borders.co.uk
- [10] Oliver, R.R., 1993, Ordnance Survey Maps, a concise guide for historians, Charles Close Society
- [11] Oliver, R.R., 1999, Private communication
- [12] Office for National Statistics, 2019, *Index of Place Names in Great Britain*, Index of Place Names in Great Britain (September 2019) | Open Geography Portal (statistics.gov.uk)
- [13] Ordnance Survey of Great Britain, 1911, Notes on County, Parish, Borough and other Boundaries 2nd edition
- [14] Ordnance Survey of Great Britain, 1951, Administrative Boundaries in Great Britain
- [15] Seymour, W.A. (ed), 1980, A History of the Ordnance Survey, Dawson
- [16] Wikidata, 2021, Wikidata Introduction, https://www.wikidata.org/wiki/Wikidata:Introduction